Name_



PFAS: Our forever problem

Featured scientists: Gary Yoham from Miami Senior High School with Natalia Soares Quinete and Courtney Heath from Florida International University

Research Background:

Per- and polyfluoroalkyl substances (PFAS) are a group of pollutants that are found in many commonly used products. They are in clothing, non-stick pans, and even the linings of cans and other food containers. Because PFAS are used in so many everyday products, they make their way into the environment. Once these compounds are in our environment, they will be there for up to a thousand years! For this reason, PFAS are known as "forever chemicals."

Water is a very common place to find these forever chemicals. Normal water treatment processes do not remove PFAS from our drinking water. Consequently, PFAS are found in the blood of humans and animals worldwide. In humans, they have been shown to cause liver damage, cancer, harm immune systems, and other health issues.

Natalia is a researcher at Florida International University who studies PFAS and other chemicals in the environment. She wanted to make sure she shared her work with the public, as this topic is so important for us all. She thought one way to do this would be to work with local teachers.




Gary during his research experience with Natalia.

Gary, a science teacher at a school nearby, joined Natalia's lab for the summer. When the opportunity became available, Gary jumped at the chance to investigate and learn more about Florida's amazing environment and work in the field with scientists. He was so excited because Natalia had appeared on TV and radio shows and had authored articles in leading science magazines. When they met, Natalia described PFAS to Gary, and he was immediately captivated.

Gary and Natalia decided to work together to explore PFAS in Biscayne Bay. This area is a crucial estuary around Miami, providing a unique environment that supports diverse wildlife and local industries. As a young person, Gary would go shrimping along the bay. He really enjoyed the natural beauty of such a precious

1

Name_



Gary measuring levels of PFAS from water samples taken in fresh, brackish, and saltwater areas around Miami.

resource right in his backyard. Unfortunately, today, Biscayne Bay faces numerous environmental challenges.

One challenge is PFAS, which enters the estuary through water pollution that drains into the bay. Gary expected PFAS to be highest in the urban freshwater streams that drain into the bay because human activity is high, and a lot of chemicals are released into the water. He thought that the bay would also have high concentrations of PFAS because the streams drain into the bay, but the surrounding land limits the water from mixing with the ocean. Once the water makes it to the ocean, the

chemicals should be able to mix with the larger body of water, lowering the concentration of PFAS.

Gary and Natalia identified 16 water sampling sites in water bodies near Miami. They broke these sites into three categories: (1) **freshwater** rivers that bring water from urban areas into the bay, (2) **brackish** water, which means a mixture of freshwater and saltwater, located within Biscayne Bay, and (3) **salt** water found in the Atlantic Ocean. Courtney, a graduate student in Natalia's lab, joined the team to assist Gary with collecting data and using the technical instruments needed to analyze the samples. Together, they collected one 500 mL sample from each site. To ensure accuracy in the collection of data, they collected two samples from the South Beach pump station site. Gary and Natalia brought the samples back to the lab and ran the samples through instruments that measured PFAS levels. Gary predicted that he would find high levels of PFAS in the freshwater canals and the brackish water of Biscayne Bay, but less in the open ocean.

<u>Scientific Question</u>: How do the levels of PFAS differ across water bodies near Biscayne Bay?

<u>What is the hypothesis?</u> Find the hypothesis in the Research Background and underline it. A hypothesis is a proposed explanation for an observation, which can then be tested with experimentation or other types of studies.

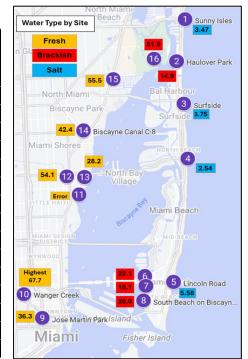
2

Name_____

Scientific Data:

Use the data below to answer the scientific question:

Site Number	Site Name	Water Type	Total PFAS concentration (ng/L)
1	Sunny Isles	Salt	3.5
2	Haulover Park	Brackish	14.9
3	Surfside 94th St	Salt	3.8
4	North Beach	Salt	2.5
5	South Beach 18th St	Salt	5.6
6	South Beach Pump Station	Brackish	22.1
7	South Beach Pump Station	Brackish	18.1
8	South Beach 10th St.	Brackish	26.0
9	Jose Marti Park - Mia River	Fresh	36.3
10	Miami River - Wagner Creek	Fresh	67.7
12	Manatee Bend Park	Fresh	54.1
13	Little River Pocket Park	Fresh	28.2
14	Biscayne Canal	Fresh	42.4
15	Little Arch Creek	Fresh	55.5
16	Florida International University	Brackish	51.9



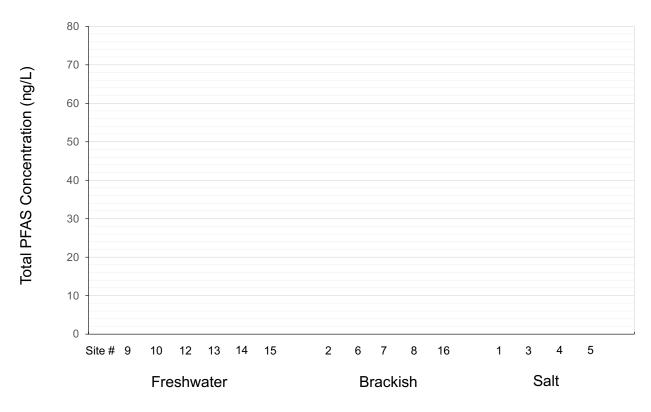
What data will you graph to answer the question?

Independent variable(s):

Dependent variable(s):

Name_____

<u>Draw your graph below</u>: Identify any changes, trends, or differences you see in your graph. Draw arrows pointing out what you see and write one sentence describing what you see next to each arrow.



Interpret the data:

Make a claim that answers the scientific question, how do the levels of PFAS differ across water bodies near Biscayne Bay?

What evidence was used to write your claim? Reference specific parts of the table, map, or graph.

4

Explain your reasoning and why the evidence supports your claim. Connect the data back to what you learned about sources of PFAS and how the mixing of water could affect their concentration.

Did the data support Gary's hypothesis? Use evidence to explain why or why not. If you feel the data are inconclusive, explain why.

<u>Your next steps as a scientist</u>: Science is an ongoing process. What new question(s) should be investigated to build on Gary's research? How do your questions build on the research that has already been done?